

SYSTEM MAPS

August 15, 2022 — July 31, 2023



MACOMB CITY ROUTES

When WIU is in session:



CAMPUS WEEKDAY ROUTES



CAMPUS NIGHT & WEEKEND ROUTES

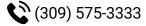
Real-Time Text Locator

Use your cell phone to find out the approximate time of arrival for the next bus.

Text 41411. Enter "gowest", a space, then the 3-number code indicated on the sign at your stop. You will recieve a response informing you of the next few busses that will arrive at that stop.

gowest 111
Example text

















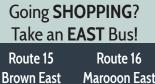








Macomb, Illinois | August 15, 2022 - July 31, 2023



Marooon East

SE

Going to the **HOSPITAL**? Take Route 19 Route 19 Route 19

South SW

City Center Times					
:10	:40				
Route 15 Brown East	Route 15 Brown West				
Route 16 Maroon West	Route 16 Maroon East				
Route 18 Central	Route 18 NW				
Route 19	Route 19				
South SW	SE				

Going to **CAMPUS**? Take a WEST Bus!

Route 16 Maroon West

Route 15 **Brown West**

Route 18 NW





Scan the QR Code to visit our site. See live routes, links to our mobile app, maps, policies, and more!







cityofmacomb.com/public-transportation/

RIDER POLICIES

- The bus will stop at designated stops. Please do not ask the driver to stop at a location which is not designated.
- The driver will not stop if there are no visible passengers at the bus stop and there is no request to exit.
- At peak times, fill back seating first all the way to the front; then, use standing room from the back to the front.
- During peak times, passengers should try to make as much standing room as possible so that the buses can carry as many passengers as possible.
- During peak times and inclement weather, the buses occasionally get full. When a bus is full and there is no passenger wanting to get off at the next stop, the bus will not stop
- No one is permitted to ride in front of the yellow line at the front of the bus. This is a violation of state law. Once the bus is full, the driver will ask for anyone in front of the vellow line to step off the bus
- Press stop request bar (yellow strips throughout the bus) or pull yellow stop request cord (located along sides of bus) just prior to the stop at which you wish to exit the bus. A polite verbal request is also acceptable.
- On timed routes, drivers will wait at most time points until the route is scheduled to continue.
- Times listed on the schedule are time points. Locate your stop between the two appropriate time points, and be at the stop early. The bus will continue to all designated locations marked on the map. Passengers should plan to be at the stop five minutes early to offset any variances.
- No eating or drinking on the bus unless required due to a medical condition.
- Smoking is not permitted on the bus; this includes any item that resembles any smoking device.
- Carrying of open alcohol containers, illegal drugs / substances, or any legal or illegal weapon is not permitted.
- Electronic devices that generate sound must be kept to a minimum while riding the bus. Headsets, ear buds, and other electronic equipment, that do not interfere with other riders or the safety of the bus, are permitted. Go West reserves the right to ask any passenger to turn his or her electronic equipment off for the safety or comfort of other riders.
- Please keep all hands inside the bus. Windows may be open in warmer weather.
- All passengers age 7 and under must be accompanied by a passenger at least 14 years of age.
- Passengers that do not follow the driver's directions are subject to removal from the bus. Police will be contacted and will meet the bus for those passengers who are unruly, disturbing the peace, or threatening the safety of other riders.
- The bus is equipped with fire extinguishers, first aid kits, and cleaning tools. If there is a need for the use of any of these items, please notify the driver.
- All mobility devices must be properly secured.
- Priority Seating is for passengers with mobility devices, disabilities, seniors, or strollers (in that order). Passengers seated in priority seating will be required to move if necessary.
- Passengers with strollers may request and use ramps to assist in accessing the bus, for those buses equipped with ramps. However, if the bus is instead equipped with a lift, the child must be removed and the stroller folded up before boarding or exiting, if done via the lift. Strollers may not be in the isle while the bus is moving.

ADA PARATRANSIT INFORMATION

For eligible paratransit riders, service may be provided to destinations or points within the proximity of, and during the times when comparable bus routes are operating. Service boundaries are the city limits of Macomb and three quarters of a mile from the comparable route. For eligibility applications, contact the Disability Resource Center at (309) 298-1884. Also, you may download the applications from our website at wiu.edu/gowest. Demand response public transportation information is available at 837RIDE.com or by calling (309) 837-RIDE.



15 Brown & 16 Maroon

16 Maroon

Monday - Friday | 7:40 AM - 6:10 PM | When University is in Session and On campus. Saturday | 11:10 AM - 5:10 PM When University is not in Session.

City Center Randolph/Pierce NB Pierce/Lafayette WB Pierce/Johnson WB Murray/Albert WB Charles/Murray NB	:40	:10	City Center Randolph/Pierce NB Dudley/Pierce SB YMCA on Dudley SB Dudley/Jackson(Walgreens) SB Haymaker's Jackson/Mechanic EB Jackson/Pearl EB Jackson/White EB	:40	:10	City Center Taco Bell (Jackson/Albert) WB McDonald's West on Jackson WB Dairy Queen on Jackson WB Jackson/Normal WB Jackson/Columbia WB
Charles/Elting NB North Quad NB University Services Building WB Vince Grady Field WB Brophy Hall	:45	:16	Plaza & Theatre Prairie/Carroll NB Prairie/Adams NB Prairie View Homes EB Prairie View Homes East Village at Wheeler EB	:46	:16	Aspen Court SB Collins/Jackson NB Creekside Park & Turnberry 3 NB Wigwam Hollow/Riverview Drive NB Wigwam Hollow/Pollock Drive NB University/Wigwam Hallow EB University/Linden (Newman Center)
Thompson Hall Currens Hall	:52	:22	Walmart SB Arby's Hy-Vee Aldi Carroll/Prairie WB	:52	:22	Horrabin Hall Shelter Browne Hall SB Corbin Cutout
Horrabin Hall Shelter Browne Hall SB	:53		Prairie/Jackson (Casey's) Kiljordan (Jackson) Hampton Inn on Jackson		:26	Adams/Normal (Olson) EB Adams / Sherman EB
Corbin Cutout Adams/Normal (Olson) EB Adams / Sherman EB Linc/Wash / Grote EB Clay / Calhoun SB	:57	:28	Walmart Walmart Exit Village at Wheeler WB Prairie View Homes-East WB Wheeler/Prairie WB Wheeler/Bonham WB	:58	:27	Clay / Calhoun Calhoun / Charles EB Charles/Adams NB Charles/Pierce NB Charles/Murray NB
Calhoun / Ward WB Jackson Street Pub on Jackson EB			Wheeler/White WB Pierce/Pearl WB MTC (Pierce/Mechanic) WB		:31	Charles/Elting NB North Quad NB
McDonalds West on Jackson EB Vitale's (Jackson/Albert) EB			Pierce/Edwards WB Pierce/Dudley WB Pierce/Randolph WB		:33	Super 8 (USB) EB Pierce/Randolph EB
City Center	:10	:40	City Center	:10	:40	City Center

City Routes



Route 15/16 East



Route 16 Maroon West

Route 18

Northwest



Route 18 Central



Route 19 Southeast



Route 19 South



Route 19 Southwest



On Mon-Fri

SW runs on

the hours of:

9AM

12PM

2PM

5PM

:25

Route 18

Monday - Friday | 7:10 AM - 6:10 PM Saturday | 11:10 AM - 5:10 PM

NORTHWEST

City Center :40 Taco Bell (Jackson/Albert) WI AcDonald's West on Jackson WE Dairy Queen on Jackson WE Calhoun/Ward FR Calhoun/Charles El

:17 South Side of Square East Lincoln Hall Cutout :47 Olson Cutout :49 :20 Spoon River :21 Eisenhower Tower WB

Malpass Library NB :52

Waggoner (Thompson) :54 :24 Jackson/Normal WB Q-Lot :56

Vince Grady Field EB Super 8 (USB) EB New Burlington Rd/Hwy 67

River Run :01 Krohe Rd/Hurst (Hwy 6)

City Center :10

:28 DMV :32 Jackson St Market

CENTER

:10 City Center

:12 Chandler Park

:15 Jefferson House NB

Catch A Star (Pipe Piper/Clay WB Piper/Ward WB

ackson Street Pub on Jackson EB /itale's (Jackson/Albert) EB :40 City Center

Jackson/Columbia WB Aspen Court on Jackson WB The Crossing on Jackson WB

City Center :10

Route 19

Monday - Friday | 7:10 AM - 6:10 PM Saturday | 11:10 AM - 5:10 PM

SOUTHEAST

City Center :40 Spoon River :44 Eisenhower Tower WB :45 Catch A Star (Piper/Charles) WB Piper/Clay WB Raintree SB :48 Armory EB :51 Grant/Madison El Madelyn Avenue SB MDH :55 Health Services Building 1 & 2

Madelyn Avenue NB :58

YMCA NB :04

dison Schoool (Pearl/Lawndale) Jefferson House NB :01 Washington/Mechanic WB

South runs Washington/Dudley WB Walgreen's NB

all hours of operation.

On Saturday

On Mon-Fri

South runs on

the hours of:

74M 84M

10AM, 11AM

1PM

3PM, 4PM

:27 Western Trailer Court NB

SOUTH / SOUTHWEST

:10 City Center

:16 Armory EB Grant/Madison

:18 MDH

SOUTH

:22 MJSHS (Maple Ave)

:24 Harmony Lane/Johnson

:14 Spoon River

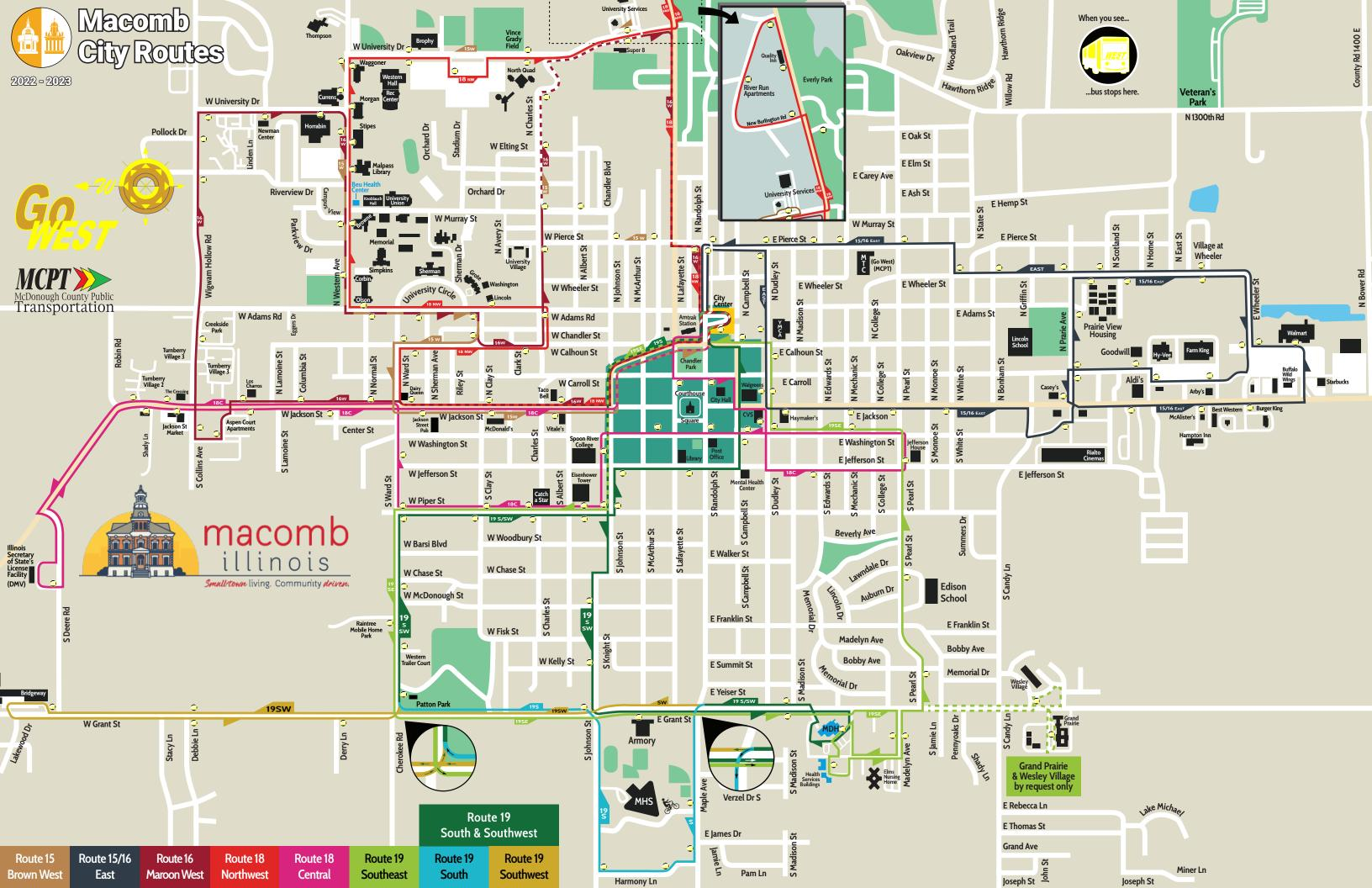
On Saturday Southwest

SOUTHWEST

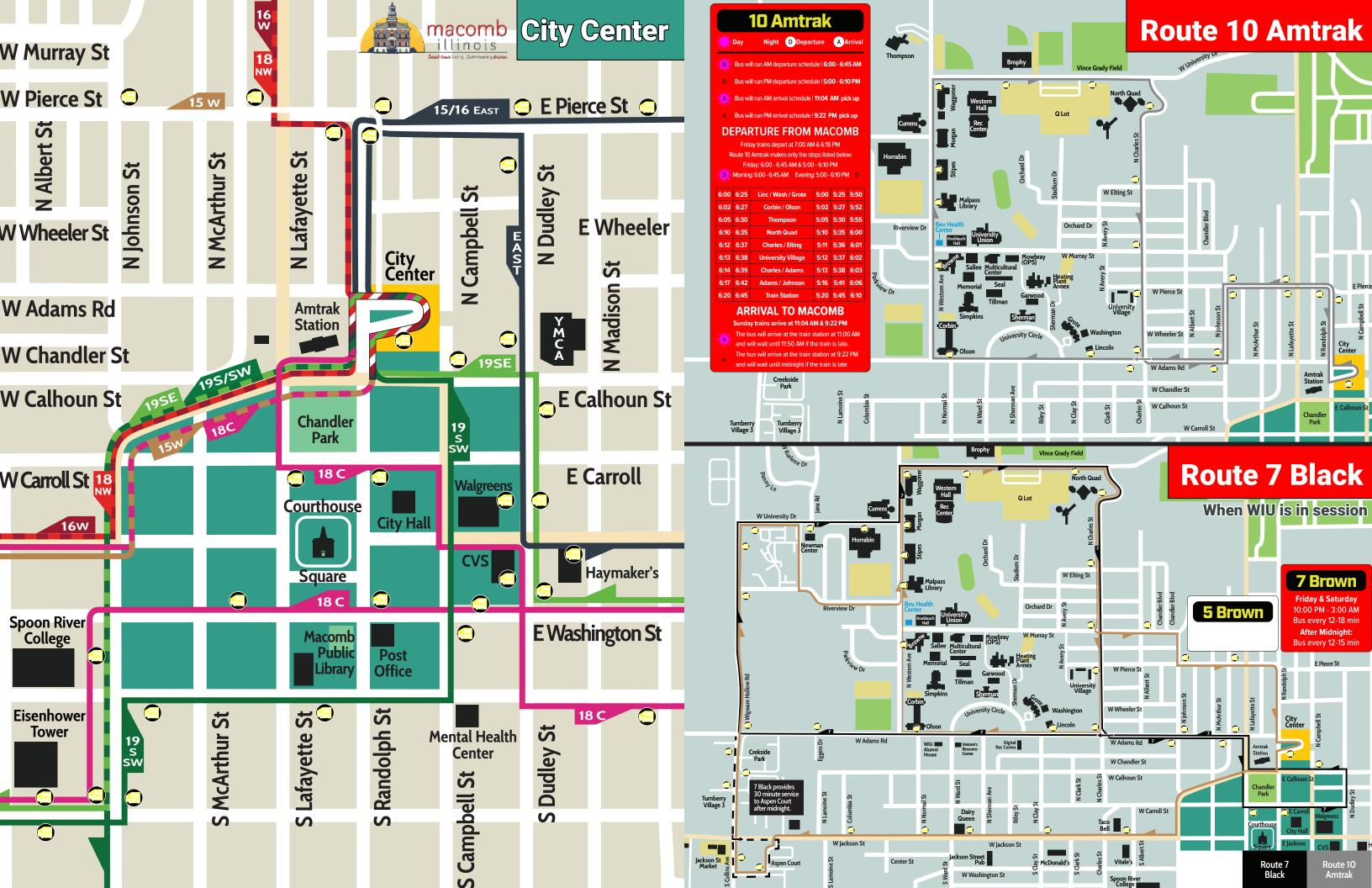
:30 Eisenhower Tower EB

:40 City Center

DOES NOT RUN









Go West Calendar | August 15, 2022 - July 31, 2023





OCTOBER 2022								
Su	M	T	W	Th	F	Sa		
					Ö	1		
2 (A	3	4	5	6	7 (8		
9 (4	10	11	12	13	14 📵	15		
16 (A	17	18	19	20	21 D	22		
23 (A	24	25	26	27	28 D	29		
30 (A	31							







FEBRUARY 2023								
S	u	M	T	W	Th	F	Sa	
				1	2	3 0	4	
5	V 📚	6	7	8	9	10 0	11	
12	V 💸	4Å 13 (A	14	15	16	17 (18	
19	(A)	20	21	22	23	24 (D	25	
26	(A)	27	28					

	MARCH 2023						
Su	M	T	W	Th	F	Sa	
			1	2	3 D	4	
5 (A	6	7	8	9 0	10 D	11	
12	13	14	15	16	17	18	
19 (A	20	21	22	23	24 D	25	
26 (A	27	28	29	30	31 (

APRIL 2023								
Su	M	Т	W	Th	F	Sa		
						1		
2 (A	3	4	5	6	7 (8		
9 (A)	10	11	12	13	14 (15		
16 (A)	17	18	19	20	21 (22		
23 (A	24	25	26	27	28 D	29		
30								



JUNE 2023								
Su	M	T	W	Th	F	Sa		
				1	2	3		
4	5	6	7	8	9	10		
11	12	13	14	15	16	17		
18	19	20	21	22	23	24		
25	26	27	28	29	30			

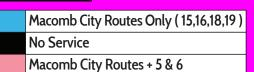
Amtrak Route Key: 🌔 Day

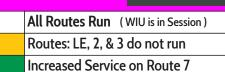
	JULY 2023							
Su	M	T	W	Th	F	Sa		
						1		
2	3	4	5	6	7	8		
9	10	11	12	13	14	15		
16	17	18	19	20	21	22		
23	24	25	26	27	28	29		
30	31							

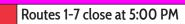
D Departure

A Arrival

Calendar Key:







Night

No service on Thanksgiving Day, Christmas Day, New Years Day, Memorial Day, & Fourth of July.

All Year Macomb City Routes:

		<i></i>	
Rout Browi	te 15 n East	Route 15 Brown West	
	te 16 n West	Route 16 Maroon East	
Rout Cen		Route 18 NW	
Rout	te 19	Route 19	
South	SW	SE	

In Session Weekday:



In Session Nights & Weekends:

Brown 5E East	Brown 5W & 5C West & Campus				
Maroon 6W West & Car		Maroon 6E East			
Fri & Sat On	ly	Route 7			

