RIDER POLICIES

- 1) The bus will stop at designated stops. Please do not ask the driver to stop at a location which is not designated.
- 2) The driver will not stop if there are no visible passengers at the bus stop and there is no request to exit.
- 3) The rear door of the bus is exit only.
- 4) At peak times, fill back seating first all the way to the front; then, use standing room from the back to the front.
- 5) During peak times, passengers should try to make as much standing room as possible so that the buses can carry as many passengers as possible.
- 6) During peak times and inclement weather, the buses occasionally get full. When a bus is full and there is no passenger wanting to get off at the next stop, the bus will not stop for waiting passengers.
- 7) No one is permitted to ride in front of the yellow line at the front of the bus. This is a violation of state law. Once the bus is full, the driver will ask for anyone in front of the yellow line to step off the bus.
- Just prior to the stop at which you wish to exit the bus, indicate your wish to exit at the next stop by pressing the red or yellow stop request buttons or pulling the stop request cord. A polite verbal request is also appreciated.
- 9) On timed routes, drivers will wait at most time points until the route is scheduled to continue.
- Times listed on the schedule are time points. Locate your stop between the two appropriate time points, and be at the stop early. The bus will continue to all designated locations marked on the map. Passengers should plan to be at the stop five minutes early to offset any variances.
- 11) No eating or drinking on the bus unless required due to a medical condition.
- 12) Smoking is not permitted on the bus; this includes any item that resembles any smoking device.
- 13) Carrying of open alcohol containers, illegal drugs / substances, or any legal or illegal weapon is not permitted.
- Electronic devices that generate sound must be kept to a minimum while riding the bus. Headsets, ear buds, and other electronic equipment, that do not interfere with other riders or the safety of the bus, are permitted. Go West reserves the right to ask any passenger to turn their electronic equipment off for the safety or comfort of other riders.
- 15) Please keep all hands inside the bus. Windows may be opened in warmer weather.
- 16) All passengers age 7 and under must be accompanied by a passenger at least 14 years of age.
- Passengers who do not follow the driver's directions are subject to removal from the bus. Police will be contacted and will meet the bus for those passengers who are unruly, disturbing the peace, or threatening the safety of other riders.
- 18) The bus is equipped with fire extinguishers, first aid kits, and cleaning tools. If there is a need for the use of any of these items, please notify the driver.
- 19) All mobility devices must be properly secured.
- Priority Seating is for passengers with mobility devices, disabilities, seniors, or strollers (in that order). Passengers seated in priority seating will be required to move if necessary.
- 21) All passengers may request ramps to board and exit the bus if needed.
- Passengers with strollers may request and use ramps to assist in accessing the bus, for those buses equipped with ramps. However, if the bus is instead equipped with a lift, the child must be removed and the stroller folded up before boarding or exiting via the lift. Strollers may not be in the aisle while the bus is moving.
- No animals, except those designated as a service animal, are allowed on the buses. Passengers with a service animal must be in full control of the animal.
- Folding wagons are allowed on the bus, however items must be removed from the wagon, then folded down and kept out of the aisle. Wagons do not have priority in the handicap seating area.

ADA PARATRANSIT INFORMATION

For eligible paratransit riders, service may be provided to destinations or points within the proximity of, and during the times when comparable bus routes are operating. Service boundaries are the city limits of Macomb and three quarters of a mile from the comparable route. For eligibility applications, contact the Disability Resource Center at (309) 298-1884. Also, you may download the applications from our website at cityofmacomb.com/public-transportation/. Demand response public transportation information is available on our website or by calling (309) 837-RIDE.



SYSTEM MAPS

As of August 1, 2024



MACOMB CITY ROUTES

When WIU is in session:



CAMPUS WEEKDAY ROUTES



CAMPUS NIGHTS & SUNDAYS

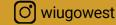


Late Night, AMTRAK, & Weekday Shuttle











cityofmacomb.com/public-transportation/





City Routes


Macomb, Illinois | As of August 1, 2024



Route 15 Route 16 Marooon East Brown East

Going to the HOSPITAL? **Take Route 18**

Route 18 South





:10 :40 Route 15 Route 15 **Brown East** Route 16 Route 16 **Maroon East** Maroon West

Route 18

Central

For River Run. DMV & Bridgeway

Route 19 Shuttle

Going to CAMPUS?

Take a WEST Bus

Route 15

Brown West

E Wheeler St

Route 16

Maroon West

Scan the QR Code to visit our site. See live routes. links to our mobile app, maps, policies, and more!

Route 18

South

cityofmacomb.com/public-transportation/



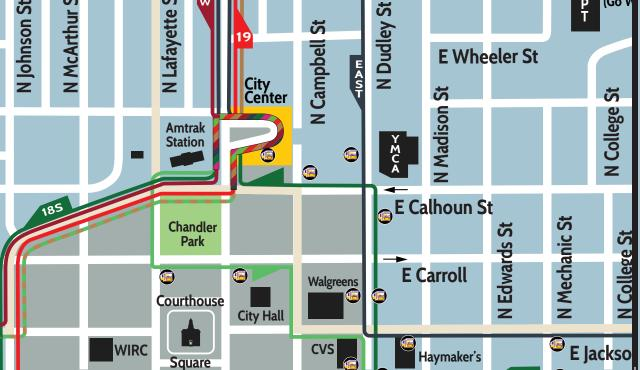


City Center: Where city routes meet

W Calhoun St

W Carroll St





Go West Calendar | As of August 1, 2024

AUGUST 2024 Su M T W Th F Sa


	-	JĽF	I CI	IDE	n Z	024	
Sı	J	M	T	W	Th	F	Sa
1 (A A	2 A	3	4	5	6 (0	7
8 (Â.	9	10	11	12	13 (14
15 (Â.	16	17	18	19	20 (21
22 (Â.	23	24	25	26	27 (28
29 (Â	30					





	DECEMBER 2024							
Su	M	T	W	Th	F	Sa		
1 (A	2	3	4	5	6 (b	7		
8 (A	9	10	11 (12 (13 D	14		
15	16	17	18	19	20	21		
22	23	24	25	26	27	28		
29	30	31						

	JANUARY 2025							
a		Su	M	Т	W	Th	F	Sa
					1	2	3	4
		5	6	7	8	9	10	11
		12 (A	13	14	15	16	17 (18
		19 (A	20 A	21	22	23	24 D	25
		26 (A	27	28	29	30	31 (



	MARCH 2025						
Su	М	T	W	Th	F	Sa	
						1	
2 (A	3	4	5	6 (☆ 7 •	8	
9	10	11	12	13	14	15	
16 (A)	17	18	19	20	21 (D	22	
23 (A	24	25	26	27	28 D	29	
30 (A	31			<u> </u>			
		J					

APRIL 2025								
Su		M	Т	W	Th	F	Sa	
			1	2	3	4 (D	5	
6	(A)	7	8	9	10	11 (D	12	
13	(A)	14	15	16	17	18 (D	19	
20	(A)	21	22	23	24	25 (26	
27	(A)	28	29	30				



JUNE 2025								
Su	М	T	W	Th	F	Sa		
1	2	3	4	5	6	7		
8	9	10	11	12	13	14		
15	16	17	18	19	20	21		
22	23	24	25	26	27	28		
29	30							

	JULY 2025						
Su	Su M T W Th F S						
		1	2	3	4	5	
6	7	8	9	10	11	12	
13	14	15	16	17	18	19	
20	21	22	23	24	25	26	
27	28	29	30	31			

Calendar Key:

W Murray

15/16 EAST

(Go \

No Service Only Routes 15,16,18, & 19 (19 runs M-F) All Routes Run (WIU is in Session)

Routes: LE, 2, & 3 do not run
Routes 1-7 close at 5:00 PM
Macomb City Routes + 5 & 6

F	Running Sunday Schedule						
Amtrak Route Key							
Da	y Night	Departure	Arrival				

No Service on Thanksgiving Day, the day after Thanksgiving, Christmas Day, New Years Day, Memorial Day, Fourth of July, and Sundays when WIU is not in session.

All Year **Macomb City Routes:**

Route 15	Route 15
Brown East	Brown West
Route 16	Route 16
Maroon West	Maroon East
Route 18	Route 18
Central	South

In	Se	SS	ion	1
W	ee	kd	ay:	

All Macomb City Routes				
1 Leatherneck	Route 2			
Express	Purple			
Route 3	Route 2			
Blue	Express			

In Session Nights:

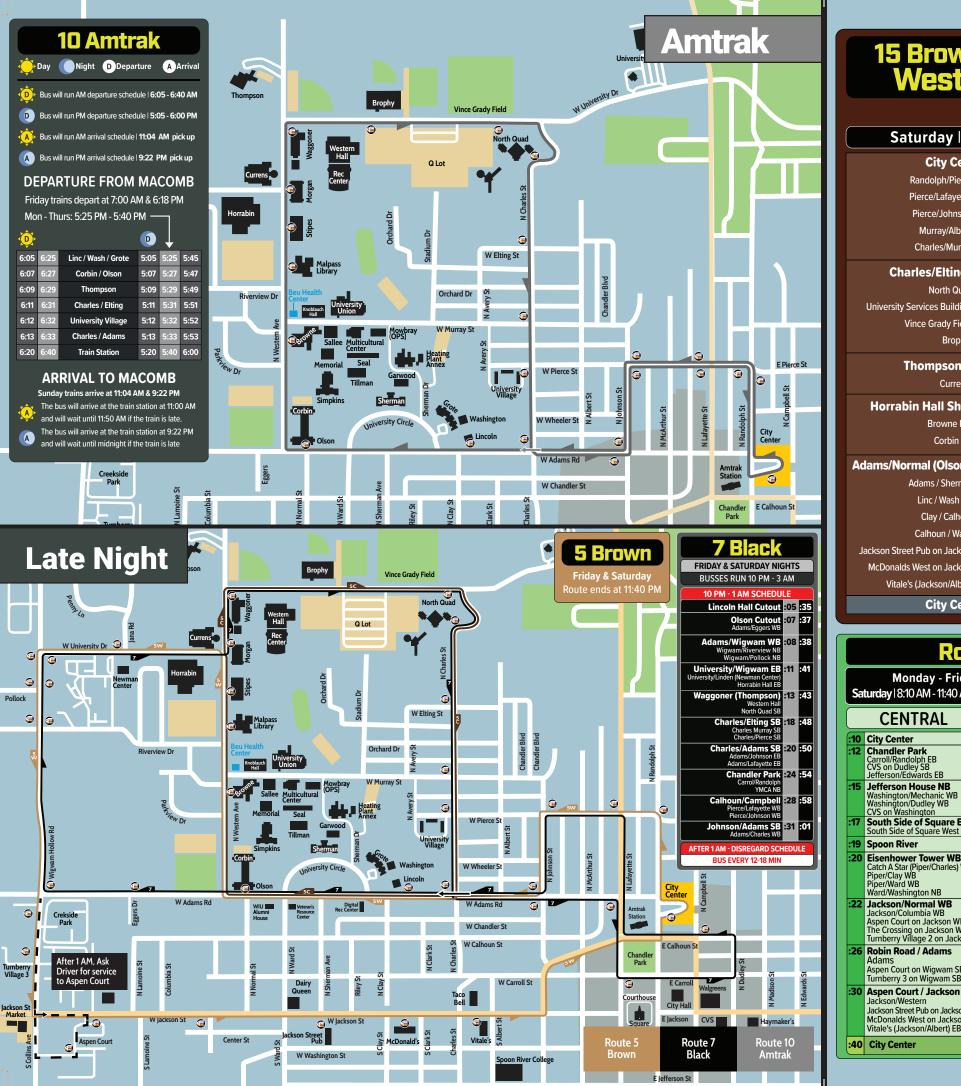


In Session Sunday:



19 Weekday Shuttle

Publication designed by Rafael A. Obregon



15 Brown West

15 Brown & 16 Maroon

16 Maroon

Monday - Friday | 7:40 AM - 5:40 PM

Saturday | 8:10 AM - 11:40 AM [1 hour break] 12:40 PM - 5:40 PM

Saturday 0.10			ביום וווא סד.	-		01111 5:401111
City Center Randolph/Pierce NB Pierce/Lafayette WB Pierce/Johnson WB Murray/Albert WB	:40	:10	City Center Randolph/Pierce NB Dudley/Pierce SB YMCA on Dudley SB Dudley/Jackson(Walgreens) SB Haymaker's Jackson/Mechanic EB Jackson/Pearl EB	:40	:10	City Center Taco Bell (Jackson/Albert) WB McDonald's West on Jackson WB Dairy Queen on Jackson WB Jackson/Normal WB Jackson/Columbia WB
Charles/Murray NB Charles/Elting NB North Quad NB University Services Building WB Vince Grady Field WB	:45	:16	Jackson/White EB Plaza & Theatre Prairie/Carroll NB Prairie/Adams NB Prairie View Homes EB Prairie View Homes East	:46	:15	Aspen Court on Jackson WB Creekside Park & Turnberry 3 NB Wigwam Hollow/Riverview Drive NB Wigwam Hollow/Pollock Drive NB University/Wigwam Hollow EB
Brophy Hall		:19	Village at Wheeler EB Walmart on Walton Way SB Arby's	:49		University/Linden (Newman Cente Horrabin Hall EB
Thompson Hall Currens Hall	:52	:22	Hy-Vee Aldi Carroll/Prairie WB	:52	:22	Horrabin Hall Shelter Browne Hall SB Corbin Cutout
Horrabin Hall Shelter Browne Hall SB	:53		Prairie/Jackson (Casey's) Kiljordan (Jackson) Hampton Inn on Jackson Burger King on Jackson EB		:25 :26	Adams/Normal (Olson) EB Adams/Sherman EB
Corbin Cutout		20				Linc/Wash / Grote
Adams/Normal (Olson) EB Adams / Sherman EB Linc / Wash / Grote Clay / Calhoun SB	:56	:28	Walmart Walmart Exit Village at Wheeler WB Prairie View Homes-East WB Wheeler/Prairie WB Wheeler/Bonham WB	:58	ı	Clay / Calhoun SB Calhoun / Charles EB Charles/Adams NB Charles/Pierce NB Charles/Murray NB
Calhoun / Ward WB Jackson Street Pub on Jackson EB			Wheeler/White WB Pierce/Pearl WB MPT (Pierce/Mechanic) WB Pierce/Edwards WB Pierce/Dudley WB Pierce/Randolph WB		:30	Charles/Elting NB North Quad NB
McDonalds West on Jackson EB Vitale's (Jackson/Albert) EB					:32	Super 8 (USB) EB Pierce/Randolph EB
City Center	:10	:40	City Center	:10	:40	City Center

Route 18

Monday - Friday | 7:10 AM - 5:10 PM eak] 12:40 PM - 5:40 P

Sa	Saturday 8:10 AM - 11:40 AM [1 hour brown				
	CENTRAL				
:10	City Center	l			
:12	Chandler Park Carroll/Randolph EB CVS on Dudley SB Jefferson/Edwards EB		Ei Catch		
:15	Jefferson House NB Washington/Mechanic WB Washington/Dudley WB CVS on Washington		Catch		
:17	South Side of Square East South Side of Square West	l			
:19	Spoon River				
:20	Eisenhower Tower WB Catch A Star (Piper/Charles) WB Piper/Clay WB Piper/Ward WB Ward/Washington NB				
:22			Made Wesley		
:26	Robin Road / Adams Adams Aspen Court on Wigwam SB Turnberry 3 on Wigwam SB		w		
	.,,				

Jackson/Western
Jackson Street Pub on Jackson EB
McDonalds West on Jackson EB
Vitale's (Jackson/Albert) EB

	Grant/Madison EB
:55	MDH Health Services Building 1 & 2
:57	Elms at Madelyn Madelyn Handicap Accessible Wesley Village on Candy Lane NB Piper @ Candy Ln Piper / Pearl WB
:01	Jefferson House

SOUTH

City Center

Spoon River hower Tower WB:

Piper/Clay WB Piper/Ward WB

Barsi Blvd / Ward SB Raintree SB

Johnson / Grant EB

ington/Dudley WB YMCA NB : Calhoun/Campbell **City Center**

19 Wookday Shuttle

		15 Weekuay Siiuttie										
		RUNS 5X/DAY MON-FRI	AM -		PM -							
M	ı	City Center Glenwood Park New Burlington Rd/Hwy 67	7:30	9:30	12:00	2:30	4:30					
10 14 15	ı	River Run River Run Krohe Rd/Hwy 67 Quality Inn University Services Building WB Vince Grady Field WB Brophy Hall Thompson Hall Currens Hall on University University/Jana University/Wigwam Hollow	7:35	9:35	12:05	2:35	4:35					
18 51 55	ı	Wigwam / Pollock Drive SB Wigwam /Riverview Drive SB Aspen Court on Wigwam SB Turnberry 3 on Wigwam SB The Crossing on Jackson WB Turnberry Village 2 on Jackson	7:42	9:42	12:12	2:42	4:42					
J		DMV	7:47	9:47	12:17	2:47	4:47					
57		Bridgeway Grant/Debbie EB Grant/Derry EB Armory EB	7:48	9:48	12:18	2:48	4:48					
)1		MHS Maple/James SB Harmony/Maple Ave WB Harmony Lane/Johnson WB Johnson/Grant NB Johnson/Fisk NB Johnson/Piper NB Johnson/Washington NB	7:53	9:53	12:23	2:53	4:53					
0		City Center	8:03	10:03	12:33	3:03	5:03					

Stoplist Key:

NB = **N**orth**b**ound

EB = **E**ast**b**ound

SB = Southbound WB = Westbound

Campus

Leatherneck **Express**



Route 2 Purple



Route 3 Blue



Route 5 **Brown West**



Route 5 & 6 East



Route 6 Maroon West



Route 7 Black



Route 11 Red



Route 15 **Brown West**



Route 15/16 East



Route 16 **Maroon West**



Route 18 Central



Route 18 South



19 Weekday Shuttle







